
Missouri Outdoor Recreational Access Program (MRAP) Area Map



Ro

Co Rd 320/Locke

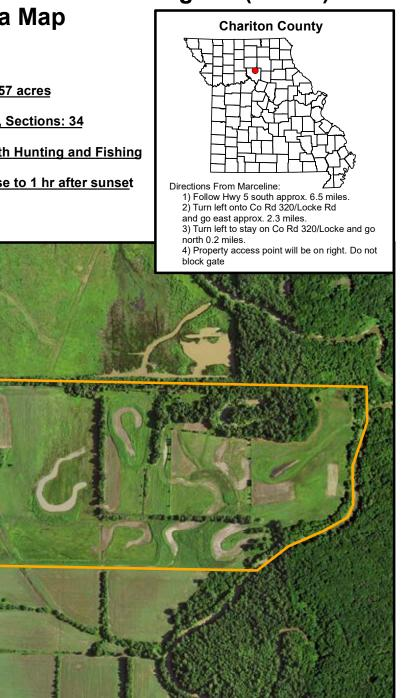
 Area Name: Hedge Hill Tract

 County: Chariton
 Size: 257 acres

 Township: 56N, Range: 18W, Sections: 34

 Public Access Allowed: Youth Hunting and Fishing

 Area open 1 hr before sunrise to 1 hr after sunset

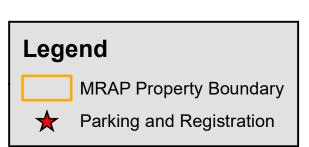


PLEASE RESPECT PRIVATE PROPERTY WALK-IN WILDLIFE VIEWING ONLY ALL OTHER ACTIVITIES PROHIBITED PARKING IN DESIGNATED AREA ONLY STAY ON MRAP PROPERTY; NO TRESPASSING NO TRAPPING NO LITTERING NO TARGET SHOOTING, CAMPING, OR ALCOHOL NO FIREWORKS, BIKING, HORSEBACK RIDING DO NOT OPEN GATES & AVOID DAMAGING FENCES NO EQUIPMENT OR GEAR MAY BE LEFT OVERNIGHT

0

0.1

0.2



0.8 ■ Miles

SPECIAL REGULATIONS APPLY. GO TO: HTTPS://MDC.MO.GOV/MRAP

0.4

0.6